



UNITED NATIONS/JAPAN WORKSHOP ON SPACE WEATHER

"Science and Data Products from ISWI Instruments" 2-6 March 2015, Fukuoka, Japan

Space Weather Activities in National Space Agency of Malaysia: Past, Present and Future

Presented by: Nyanasegari Bhoo Pathy

Zahira Md Radzi, Zulia Kurnia Dewi, Mhd Fairos Asillam, Noordin Ahmad

Space Science Research Division
National Space Agency (ANGKASA)
Ministry of Science, Technology and Innovation
MALAYSIA





Overview of ANGKASA

Vision : Harnessing space as a platform for knowledge generation, wealth creation and society well-being.

Mission: To develop the country's potential in the space sector to support the development on the new economy, generate knowledge and strengthen the national security infrastructure.

Core Business

- ✓ Space Education and Awareness
- ✓ Space System and Ground Infrastructure
- ✓ Space Industry and Application Development
 - ✓ Space Science and Research Division
 - ✓ Space Law and Policy





INTRODUCTION: Malaysia ISWI Program

Malaysia has joined the international initiative "International Space Weather Initiative (ISWI)" which is an international program of research and education on space weather on July 2010.

Malaysia has also established a National Working Committee in which coordinated by the National Space Agency of Malaysia (ANGKASA)

Objectives of Malaysia ISWI Working Committee are:-

- i. To develop space weather research activities and services in Malaysia;
- ii. To encourage local, regional and international collaborations in space weather; and
- iii. To educate and promote space weather to the public through education and public awareness programmes.





SPACE WEATHER ROADMAP

2015

Automated Early warning system

- Development of various model to support NSWLC
- Set-up Antenna farm at PAN

2011:

-Installation of CALLISTO, AGREES, SID. GISTM. GPS Station

-Development of radio astronomy antenna for SW application

-Kick-off of NSWLC

My GNSSnet for NRT Ionospheric Monitoring

2005

Langkawi **National Observatory** (LNO)

MAGDAS in LNO

Set-up

Solar

telescope

systems

2020


Operation of space weather services





LANGKAWI NATIONAL OBSERVATORY (LNO) ESTABLISHED IN YEAR 2005











INVOLVEMENT IN INTERNATIONAL INITATIVES THROUGH MAGDAS LANGKAWI

- ✓ International Heliophysical Year (IHY)
 -2007 → MAGDAS-1
- ✓ International Space Weather Initiatives
 (ISWI) 2012→ Callisto, MAGDAS-9, SID
 device, AGRESS (African GPS Receivers for
 Equatorial Electrodynamics Studies)





PART 1: UPDATE ON ISWI INSTRUMENTS IN MALAYSIA

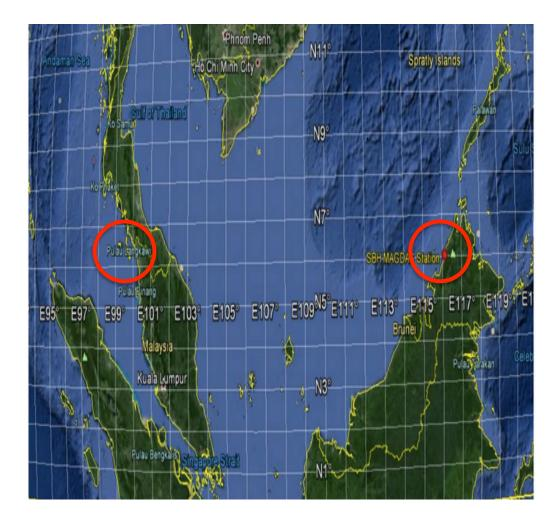




MAGDAS in Malaysia

1 st unit of MAGDAS in Malaysia was installed at Langkawi National Observatory, Langkawi (LNO) in year 2006;

2nd unit of MAGDAS was installed in University Malaysia Sabah (UMS), in year 2013







(MAGDAS-9 INSTALLATION) in 2012 at Langkawi





MAGDAS in LANGKAWI







MALAYSIAN PROJECTS/STUDIES USING MAGDAS

NO	RESEARCH TITLE	MAGDAS STATION	INSTITUTION	FIELD
1.	Ionospheric & magnetic field effects observed during the 2005 geomagnetic storms in the South-East Asia sector	Langkawi, Malaysia	UKM	Space Weather Instrumentation
2.	Determination of fractal properties of geomagnetic field derived from MAGDAS	Langkawi, Malaysia	UKM	Space Weather Instrumentation, Statistical
3.	Scaling and fractal properties of the horizontal geomagnetic field at the tropical stations of Langkawi and Davao in February 2007	Langkawi, Malaysia, Davao, Philippines	UKM	Space Weather Instrumentation, Statistical
4.	Power spectrum analysis of horizontal geomagnetic field component time series at Station Cebu, Philippines in December 2005	Cebu, Philippines	UKM	Space Weather Instrumentation, Statistical
5.	The hust exponents of the geomagnetic horizontal component during quiet and active periods	Cebu & Davao Philippines	UKM	Space Weather Instrumentation
6.	Correlation analysis between MAGDAS data and lonospheric parameter	Manado, Indonesia	UITM	Space Weather



AGENSI ANGKASA NEGARA, KEMENTERIAN SAINS, TEKNOLOGI DAN INOVASI

National Space Agency, Ministry of Science, Technology and Innovation



NO	RESEARCH TITLE	MAGDAS STATION	INSTITUTION	FIELD
7.	Characterization of regional Earth Magnetic activity based on MAGDAS data	North, equatorial and South region	UITM	Geophysics
8.	Monitoring and analysis MAGDAS data during lonospheric Events (Geomagnetic storm, SID, TID)	Ashbetsu, Japan	UITM	Space Weather
9.	Correlation between Electromagnetic Page Phenomena and Earthquake 25% Geo	EMMEAT Seram, On Innesis		Geophysics
10.	Gravity data processing for the Andaman Sea (on 2008)	Langkawi, Malaysia	Petroleum Geoservices Exploration (M) Sdn. Bhd.	Geophysics
11.	Studies of geomagnetic field fluctuations using Magnetic Data Acquisition System (MAGDAS) – the Malaysian Beginning.	Langkawi, Malaysia	ANGKASA	Space Weather, general
12.	Langkawi geomagnetic study approaching to solar maximum	Langkawi, Malaysia	ANGKASA	Space Weather, general
13.	The Profile of Daily Geomagnetic Field Variation and its Correlation with Neutral-to- ground Current of A Power Transformer in A Transmission Line	Langkawi, Malaysia	UTM	Space Weather









Malaysia-MAGDAS MoU

Malaysia-MAGDAS MoU between ANGKASA, National University of Malaysia (UKM), University Malaysia Sabah (UMS), University Teknologi Mara (UITM) and ICSWSE are effective on

3rd October 2014

Malaysia-MAGDAS MoU

(Memorandum of Understanding)

Version Control Ver 1.0 11 Sept 2001 Ver 2.0 18 Oct. 2001 Ver 3.0 27 Nov. 2001

Authors of this MoU are Mr. George Maeda, Mrs. Nurul Shazana Abdul Hamid, and Dr. Mohamad Huzaimy Jusoh. Mr. George Maeda is an engineer at Interpational Center for Space Beather Science and Extraction (UCSWES) and also the Editor of the 1814 Newsletter, which is published under a United Nations mandate. Mrs. Nurul Shazana is currently a PhD candidate here at Kyushu University, Fukuoka, Japan while Dr. Mohamad Huzaimy was recently graduated from the same university.

This MoU specifies all the rights and all the responsibilities of the parties who sign this MoU. This MoU serves at the **Framework** of **Cooperation** for the use and maintenance of MAGDAS magnetometers in Malavsia.

Currently there are two MAGDAS stations in Malaysia: One in Langkawi (LKW) and one in Sabah (SBH). The details of these stations (including geographic coordinates, and a map of Malaysia with sites denoted with red dots) shall be described in Appendix B and Appendix C, Langkawi and Sabah, respectively.

It is expected that each regular member of MoU can access all

MAGDAS data for education purposes or for research purposes. Data must be requested through normal channels. This means contacting ICSWSE and signing the Data Release Form, which is attached as Appendix D. Appendix D is managed by the PI of the MAGDAS Proiect.

1.0 Responsibilities

This section clarifies general and specific responsibilities of each party mentioned in Appendix A.

All parties in Malaysia

- 1. Use and protect MAGDAS data appropriately.
- Monitor real time data of LKW and SBH stations and immediately inform ICSWSE in case of any anomalies.
- Make an effort to produce staff and students who can understand and use MAGDAS data as a long-term goal.

National Space Agency of Malaysia (ANGKASA-MOSTI) Universiti Malaysia Sabah (UMS)

- 1. Maintain MAGDAS instrument.
- 2. Change data card and copy the raw data before send the
- Perform data analysis to check if there are any missing data
 and determine the course, whether it is due to power failure
- Inform ICSWSE if there will be any activity around MAGDAS instrument that can affect the data.
- Write and issue "Annual State of the Instrument Report" by end of December each year. This report will be distributed to each party by Jan 15 of each year.

Universiti Kebangsaan Malaysia (UKM)

- Help to analysis raw data copied by ANGKASA-MOSTI and UMS
- Consult and provide appropriate training to any parties in need.

2





Capacity Building Program: National School on Space and Earth Electomagnetism (SEE), 02 – 05 Dec 2014, Langkawi

The school aim to

- a) establish effective mechanisms for nurturing and sharingthe development and experiences in space weather research and education focusing on electromagnetism among Malaysia-MAGDAS MoU Members, researchers and students.
- b) promote cooperation in the field of education, research and popularisation of electromagnetism studies using Magnetic Data Acquisition System (MAGDAS) magnetometer platform with the cooperation from International Center for Space Weather and Education (ICSWSE), Kyushu University, Japan.

The sessions were divided into scientific research talks, hands on training, student presentations and close meeting for Malaysia-MAGDAS MoU Members.







ANGIGIE

National School on Space and Earth Electomagnetism (SEE), 02 – 05 Dec 2014, Langkawi









Hands on Training Session









INTRODUCTION: Space Weather Program using SuperSID

- Through ISWI Instrument Program, Malaysia has received 3 Sudden Ionospheric Disturbance monitors (SuperSID) that were developed by Stanford University Solar Center.
- ANGKASA has distributed the monitor to 2 local university which is Universiti Kebangsaan Malaysia (UKM) and Universiti Malaysia Pahang (UMP) and installed one SuperSID in Langkawi National Observatory (ONL).








Installation in LNO

 The SuperSID was installed in Langkawi National Observatory (LNO) on 9 October 2012.















EDUCATION PROGRAM- Space Weather Innovation Competition 2013

Ministry of Education of Malaysia (MOE).

- The purpose of this competition is to provide exposure and to enhance science education through the study on space weather using the SID monitors.
- This competition is open to all secondary school students in Malaysia.
- Schools are only allowed to send in one team comprises of 4 students supervised by 2 teachers.
- The students are required to assemble the electronic component parts, build their own antenna and monitor and analyse the data.
- The students also required to send in their report of activities via official website provided for this competition.











12 JUN 2013 @ RABU

NASIONAL 0 27



Pertandingan inovasi cungkil saintis muda

Kuala Lumpur: Pelajar seko- 2013 - Pembudayaan Sains, lah menengah seluruh negara berpeluang bergelar saintis muda cuaca angkasa dengan menyertai Pertandingan Inovasi Cuaca Angkasa anjuran Agensi Angkasa Negara (ANGKASA) dengan kerjasama Institut Sains Angkasa Universiti Kebangsaan Malaysia.

Pertandingan di bawah Program Gerakan Inovasi Nasional

Teknologi dan Inovasi itu memberi pendedahan kepada peserta melakukan penyelidikan mengenai cuaca angkasa menggunakan instrumentasi yang dinamakan 'Sudden Ionospheric Disturbance' (SID).

Mampu ukur tahap

Instrumentrasi khas ini mampu mengukur tahap gangguan cuaca angkasa di lapisan atmosfera bumi.

Pertandingan terbuka kepada pelajar Tingkatan Empat dan Lima yang berada di sekolahsekolah yang berdaftar dengan Kementerian Pelajaran Malaysia dan Maktab Rendah Sains Mara (MRSM) sahaja.

Untuk pendaftaran penyertaan, guru pembimbing perlu mendaftar nama sekolah bagi

mendapatkan kata nama dan kata laluan serta maklumat lanjut pertandingan dalam laman web inovasisid2013.angkasa.gov.mv.

Maklumat lanjut dan pertanyaan mengenai pertandingan boleh diperoleh dengan menghubungi urus setia pertandingan, Zulia Kurnia Dewi Nurlisman di talian 03-3180 4377 atau e-mel zulia@angkasa.gov.mv















CALLISTO (Compound Astronomical Low Cost Low Frequency Instrument for Spectroscopy Observatory)

 Installation at Malaysia Space Centre, Banting on 20 – 22 Feb 2012 with the collaboration of University Malaya (UM) participation from University of Malaysia (UKM) and University Teknologi Mara (UITM) with the expert, Christian Monstein, ETH Zurich, Switzerland



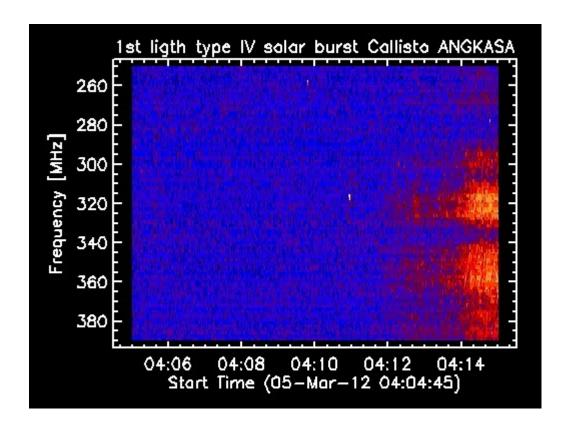






CALLISTO

• First light: 05 March 2012





AGENSI ANGKASA NEGARA, KEMENTERIAN SAINS, TEKNOLOGI DAN INOVASI

National Space Agency, Ministry of Science, Technology and Innovation



CALLISTO: Research Outputs



The Beginning Impulsive of Solar Burst Type IV Radio Emission Detection Associated with M Type Solar Flare

Z.S.Hamidi¹*, Abidin, Z.Z1, Ibrahim, Z.A.1,C. Monstein², N.N.M.Shariff1 and M.Sabaghi¹

¹Faculty of Science, University Malaya, 50603 Kuala Lumpur, Malaysia ²Institute for Astronomy, ETH Zurich, Switzerland

Email: zsharizat@yahoo.co.uk

(Received May 2012; Published Jun 2012)

ABSTRACT

First light detection of solar burst type IV in Malaysia in the region of 260 MHz till 380 MHz has been successfully detected on 5th March 2012. This significant solar burst variations is associated with solar flare type M level 2.0 occurred from 0412UT. Due to the effect, strong bursts that caused by extraordinary solar flares due to magnetic reconnection effect potentially induced in the near-Earth magneto tail. One possible reason behind the formation of this very complex long duration of this loop is the magnetic reconnection and disruption of the loops which is observed during flare maximum. Sunspot 1429 active region was a site of several intense in several days. In Malaysia, monitoring solar burst in radio region is just in beginning by involved the project under International Space Weather Initiative (ISWI) since 2011. We also analyzed multi wavelength observation from different sites as continuity of the phenomenon. Observations presented in this paper confirmed that Malaysia can be one of the potential countries to focus on solar monitoring solar radio emission at low-broadband frequency (45-870) MHz using ground-based telescope due to 12 hours per day throughout a year.



Application of Log Periodic Dipole Antenna (LPDA) in Monitoring Solar Burst at Low Region Frequencies Region

Z.S.Hamidi*^{1,2}, N.M.Anim¹, N. N.S.Hakimi², N.Hamzan², A.Mokhtar¹, N.Syukri¹, S.Rohizat¹, I.Sukma¹, Ibrahim, Z.A.¹, Z.Z.Abidin¹, N.N.M.Shariff¹, C.Monstein³

Department of Physics, Faculty of Science, University of Malaya, 50603 Kuala Lumpur, Malaysia

Faculty of Applied Sciences, MARA University of Technology, UiTM 40450 Shah Alam Selangor, Malaysia

Jinstitute of Astronomy, ETH, Zurich, Switzerland

Email: zetvsharizat@siswa.um.edu.mv

(Received Oct 2012; Published Dec 2012)

ABSTRACT

The Sun is considered as one of the strongest radio sources and observation in radio region can provide information on structures throughout the solar atmosphere. In radio wavelengths, we could possible to investigate high quality images within an arc second resolution at different layers of the solar atmosphere. Solar monitoring in this wavelength makes various demands on the used antennas. Therefore, Logarithmic Periodic dipole Antenna (LPDA) was constructed for monitoring Sun





PART 2: Other instruments to monitor Space Weather Activity





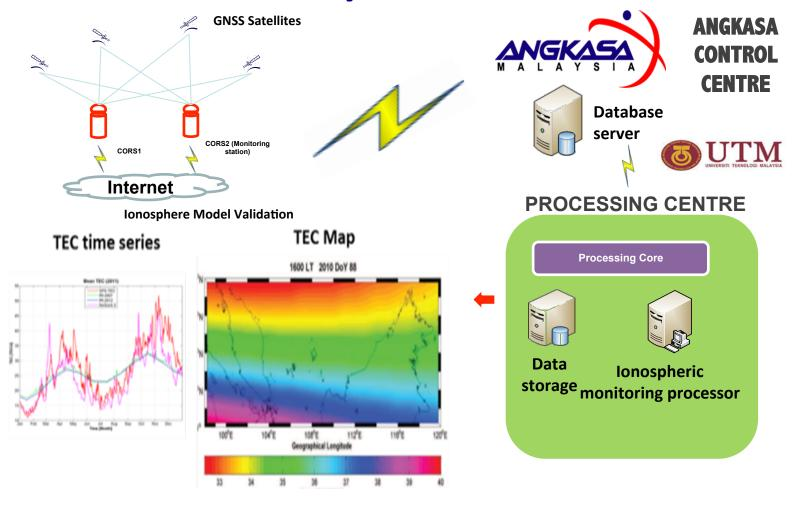
SW Research Projects 2012 - current

- Reliability Study on Ionosphere Model for SBAS System –Sciencefund from Ministry of Science, Technology and Innovation (MOSTI) – (2012-2013)
- 2. Prediction of Solar Activity through Sunspot Digital Optical observation Internal grant (2013-2015)
- 3. An Equatorial Ionosphere Index and Alert System for Space Weather Application Sciencefund from Ministry of Science, Technology and Innovation (MOSTI) (2013-2015)
- 4. Development of Dipole-Based Antenna Array System for Low Frequency Radio Astronomy Internal grant (2013-2015)
- Studies of Solar Bursts for Space Weather and Inner Structures of Active Galactic Nuclei using radio interferometer network between Malaysia and Australia - HIR UM (2013-2016)
- 6. Design and Development of Pilot National Space Weather Data Network Management System(2014 2015)






Ionospheric TEC Value & Map Generator Service by ANGKASA







GNSS CORS at LNO established in 2012












CORS National Space Centre, Banting Selangor - MGM-Net







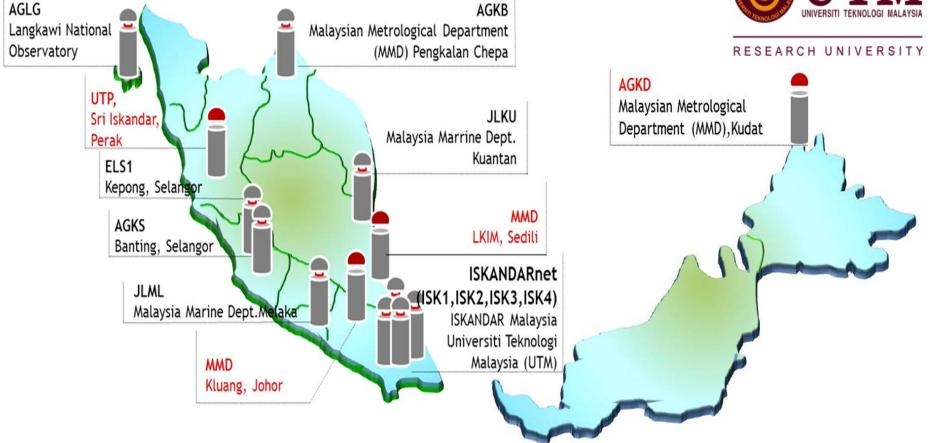




New setup of MyGNSS-net for scientific and research purpose





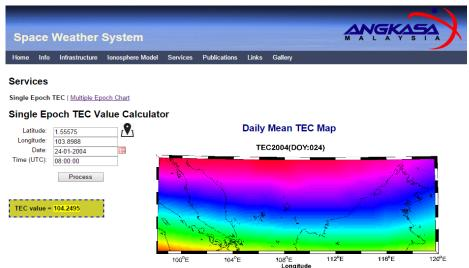












Space Weather Online

- 1st Real Time Ionospheric Monitoring Facility in Malaysia.
- Welcome to browse the website at

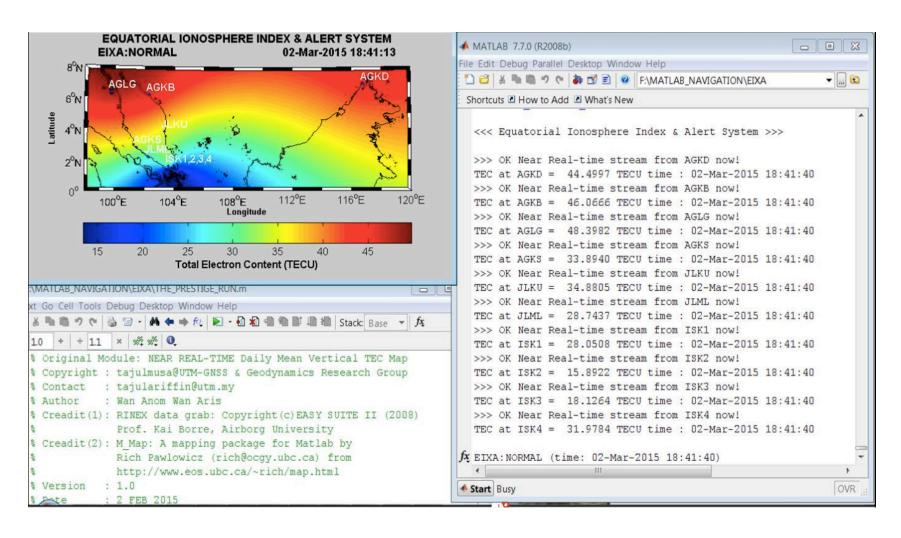
http://161.139.104.104/iono/index.php







Real Time TEC Monitoring using My-GNSSNet






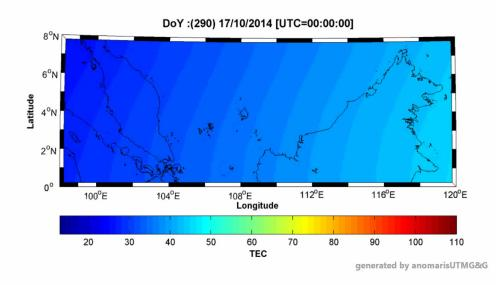




Recent result







- Giant spot group AR2192 faces Earth squarely has been identified by NASA.
- Estimated GPS-derived TEC MyGNSSnet stations has shown remarkable spatial and temporal ionospheric gradient over Malaysia region during this period.





What's Next

Space Weather Monitoring and Prediction Service –

Real-time updates and alert system on local ionospheric and space weather conditions for radio communication and other operations to support and enhance national security, defense, emergency services, public safety and industry.

The service will benefit industries whose operations can be severely affected by extreme space weather such as aviation, electric power, spacecraft and satellite-based positioning and navigation industries.





Operation of Malaysian Space Weather Lab Centre



We are looking forward to contribute our data to International Space Weather Research Community





COLLABORATION IS THE WAY FORWARD

Arigatou Gozaimasu Thank you Terima kasih







COLLABORATE, COMMUNICATE & CONNECT