```
* ISWI Newsletter - Vol. 4 No. 88
                                                04 August 2012 *
         I S W I = International Space Weather Initiative
                         (www.iswi-secretariat.org)
* Publisher:
                Professor K. Yumoto, ICSWSE, Kyushu University, Japan *
* Editor-in-Chief: Mr. George Maeda, ICSWSE (maeda[at]serc.kyushu-u.ac.jp)*
 Archive location: www.iswi-secretariat.org (maintained by Bulgaria)
          [click on "Publication" tab, then on "Newsletter Archive"]
 Caveat: Under the Ground Rules of ISWI, if you use any material from
        the ISWI Newsletter or Website, however minor it may seem
        to you, you must give proper credit to the original source.
Attachment(s):
(1) "CLUSTMAP ISWI website", 725 KB pdf, 4 pages.
                  Re:
                  The ISWI Website:
```

Dear ISWI Participant:

The ISWI website is maintained by Mitko of Bulgaria, as most of you know.

Information concerning public access patterns

I attach some information from him concerning the access patterns of his website. Both the website and this newsletter started when ISWI got underway a few years ago. Both operate under the supervision of the ISWI Secretariat --- its constitution can be found at the ISWI website under "Organization".

Please note that this newsletter is fully archived at the ISWI website for your reference and information convenience.

Most cordially yours,
: George Maeda
: The Editor

: ISWI Newsletter



This pdf circulated in Volume 4, Number 88, on 4 August 2012.



This map shows who is accessing the ISWI website, and by how much. Explanation starts on the next page. These pages were all provided by Mitko, who maintains the ISWI website for the ISWI Secretariat.

Statistics about visitors to the site www.iswi-secretariat.org

We have two kinds of statistics: 1 / visible to all, and 2 / visible only to administrator. Both these are made by independent (external) organizations. That is why they count visitors differently. Overall to both is that I should put code in this page whose visitor must be counted. For example, for the visible statistics I put this code only in the first pageand therefore will be counted only its visitors. Some specifics are listed below.

1 ClustrMaps - map of visitor locations publicly accessible stats

- the visitors counted just to the main page
- new visit is only detected if they passed more than 12 hours after the previous visit (by the same visitor)
- within these twelve hours, all visitors from one organization shall be counted only once.

 Therefore, in our case, **we have reduced number of visits**. Furthermore, should be taken into mind that often due to overloading at their server, they simply not take into account some visits.

What everyone can see is shown in Fig.1 and Fig.2.



Figure 1. Map of visitors. Yellow dots - are the visitors in the last 24 hours. Map of visitors. Red dots - are the visitors throughout the reporting period. The size of the red dots is proportional to the number of visitors from the geographical point.



Figure 2. Number of visitors. Square on the left - for the last 24 hours. Right - visitors by country. Case of Germany it is shown by which cities are the visitors.

Note: This data is updated rarely (once every 2-3 months)

2 StatCounter - invisible statistics

- the visitors counted for all pages (with few exceptions, such as Archived Newlettres)
- new visit is only detected if they passed more than 2 hours after the previous visit (by the same visitor)
- every page counts for itself (pagelodas number). Thus, we see how many pages are read by each visitor.

Furthermore, should be taken into mind that sometimes due to overloading at their server, they simply not take into account some pageloads.

Information **StatCounter** provides is abundant. Examples are given below.

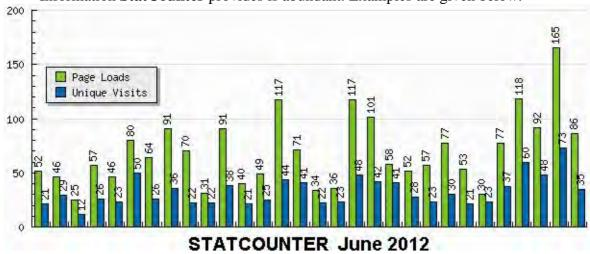


Figure 3. Statistics for whole month – day by day

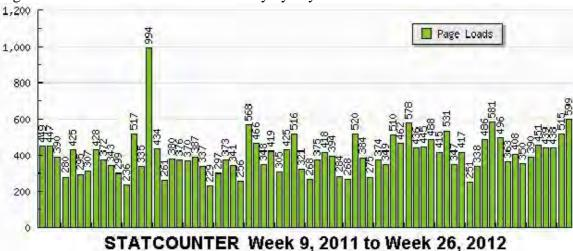


Figure 4 Statistics by week

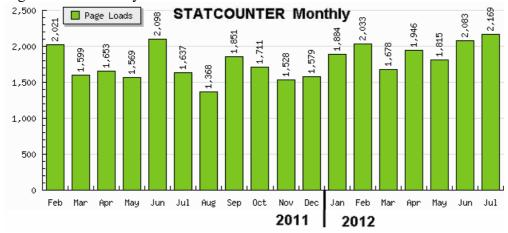


Figure 5 Statistics by month

Pageloads | Visitors

	Webpage
134 Hits	The LOGO of the International Space Weather Initiative
127 Hits _	the International Space Weather Initiative (Secretariat)
49 Hits 👊	ISWI Workshops International Space Weather Initiative
31 Hits	Current ISWI Instruments (March 2011)International Space Weather Initiative
14 Hits	ISWI-ICSWSE International Center for Space Weather Science and Education
12 Hits (_)	Calendar of ISWI Events in 2012
9 Hits	Current ISWI Instruments MAP (March 2012)International Space Weather Initiative
8 Hits	Countries Hosting Instruments - ISWI
8 Hits	Structure International Space Weather Initiative
8 Hits	Dead Lines ISWI Events
8 Hits	ISWI Training
7 Hits	OMTIs - International Space Weather Initiative
7 Hits	Instrument Providers Addresses International Space Weather Initiative
6 Hits L	ISWI-ICSWSE Inauguration of ICSWSE
5 Hits	Newsletter Archive International Space Weather Initiative
5 Hits	INSTRUMENTAL MAP - International Space Weather Initiative
4 Hits	BOOKS International Space Weather Initiative

Figure 6 Popular pages. (July 2-8, 2012).



Figure 6 Map of visitors (July 6-8, 2012).